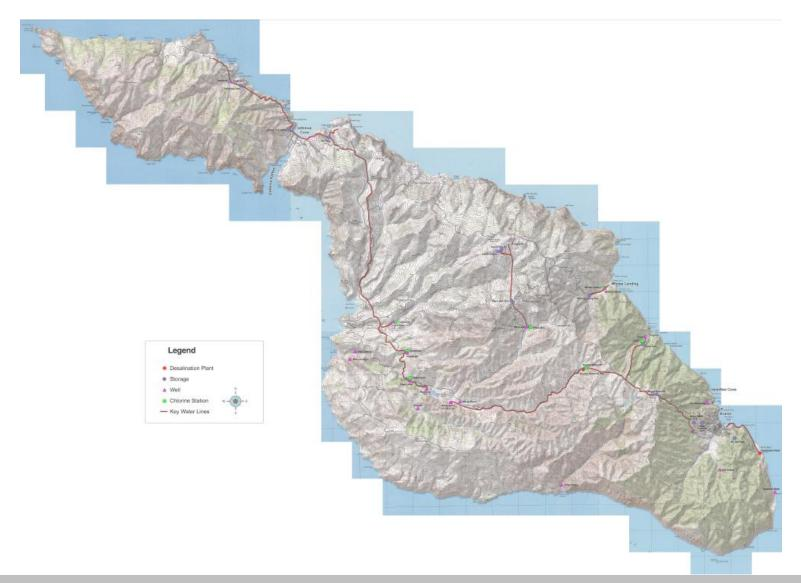
Catalina Island Water Resources Community Forum

City of Avalon Council Chambers
September 17, 2015

Catalina Island Water System



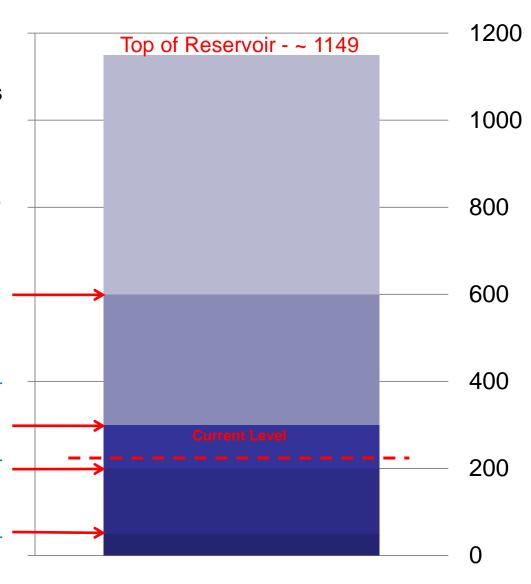
- Stage 2 Water Rationing began on August 11, 2014 which is triggered when the Middle Ranch Reservoir's water level falls below 300 acre
- As of September 17, 2015, the Reservoir water level was 223 acre feet.

Stage 1 Mandatory Water Conservation Customers are restricted in certain ways from using water when the reservoir reaches 600 acre feet

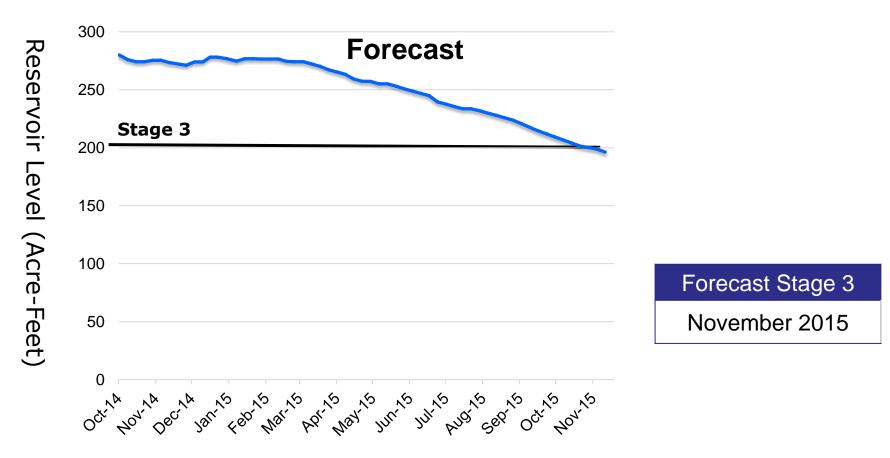
Stage 2 Mandatory Water Rationing - Customers' water usage will be reduced to **75**% of their base water usage amount if the reservoir reaches **300 acre feet**

Stage 3 Mandatory Water Rationing - Customers' water usage will be reduced to **50%** of their base water usage amount if the reservoir reaches **200 acre feet**

Stage 4 Mandatory Water Rationing - Customers' water usage will be reduced to **25%** of their base water usage amount if the reservoir reaches **50 acre feet**



Continued 25% Rationing Results Assumed



Based on 3 year monthly average water sales with little or no rainfall.

Additional Desalination Project



Howlands Landing Bedrock Well



- Originally drilled in 1930s
- Impacted by seawater in 1977 and 1991 drought events
- Replacement well drilled in 2014 to total depth of 365 feet
- Intended to be more resistant to drought impacts and seawater intrusion events
- Well construction by Dudek and Cascade Drilling
- New well operational since June 2015
- First operational bedrock well in the water system

For More Information

- If you have any general questions, a dedicated Catalina customer service representative can assist you at 1-800-367-8851 (Monday through Friday 8:00 a.m. to 5:00 p.m.).
 - Report potential water use violations
- SCE's Web page for Catalina Island customers http://www.sce.com/catalina
 - Stage 2 FAQ and variance request forms also available

Water Conservation Tips

Save Our Water – http://www.saveourh2O.org